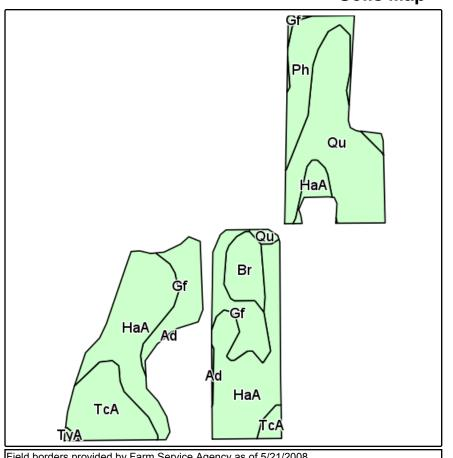

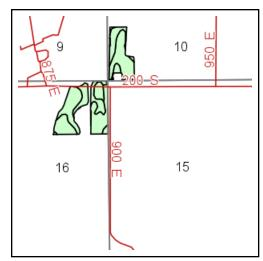
Soils Map







State: Indiana
County: La Porte
Location: 15-36N-1W
Township: Lincoln
Acres: 40

Date: **12/19/2012**



Maps provided by:

Surety

©AgriData, Inc 2012

www.AgriDataInc.com

Code	Soil Description		Percent of field	Non-Irr Class	Corn	,	Winter wheat
HaA	Hanna sandy loam, 0 to 3 percent slopes	14.5	36.0%	I	115	40	52
Qu	Quinn loam	9.4	23.6%	llw	145	35	58
Gf	Gilford fine sandy loam	5.6	14.0%	llw	149	34	60
TcA	Tracy sandy loam, 0 to 2 percent slopes	4.7	11.7%	lls	105	37	53
Ph	Pinhook loam	3.5	8.8%	llw	145	33	58
Br	Bourbon sandy loam	2.1	5.3%	llw	115	33	52
Ad	Adrian muck, drained	0.1	0.2%	IIIw	146	40	59
ТуА	Tyner loamy sand, 0 to 2 percent slopes	0.1	0.3%	IIIs	80	28	36
Weighted Average					128.2	36.6	55.1